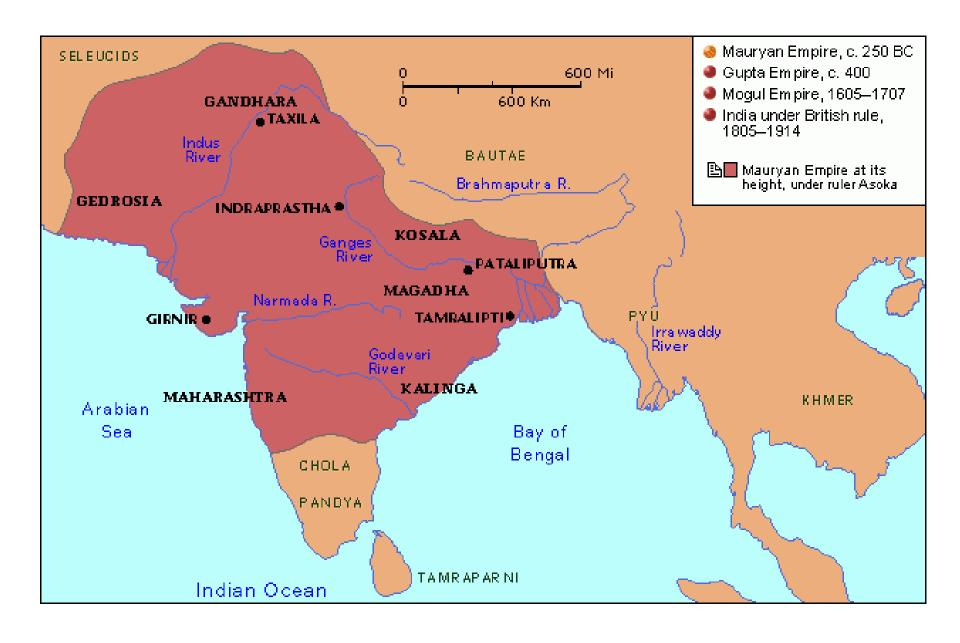
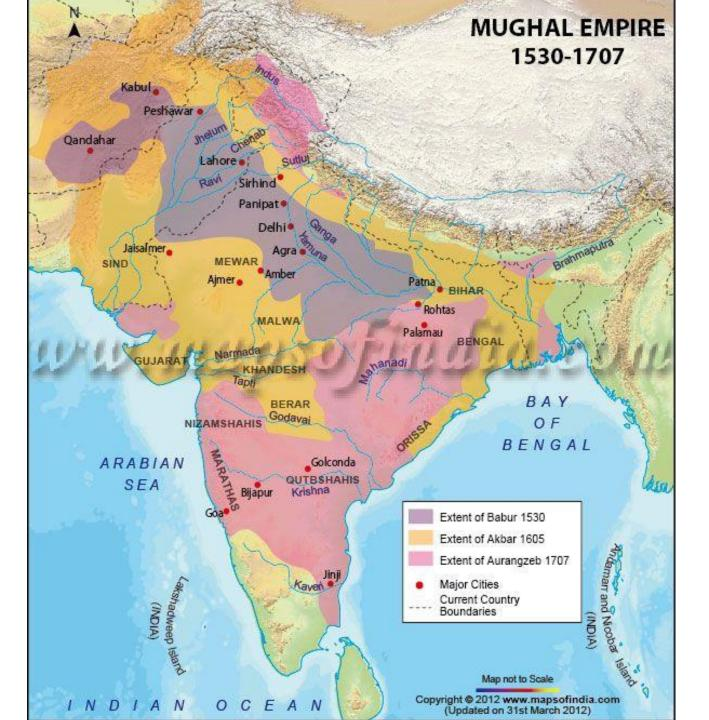
Contours of India



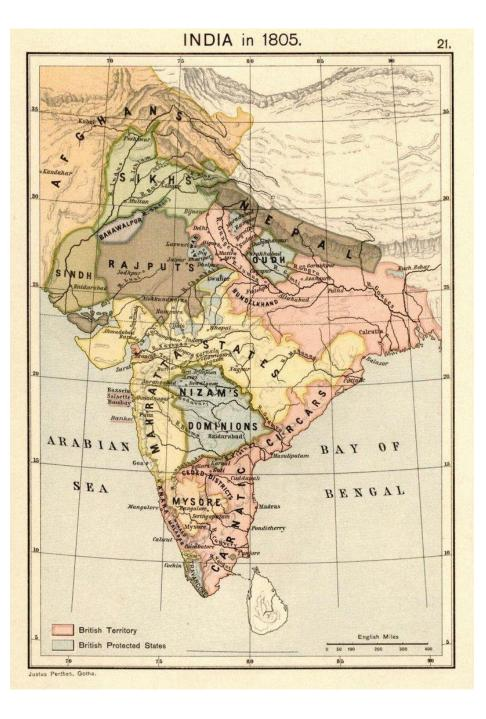
The Vishnu Purana, p. 174

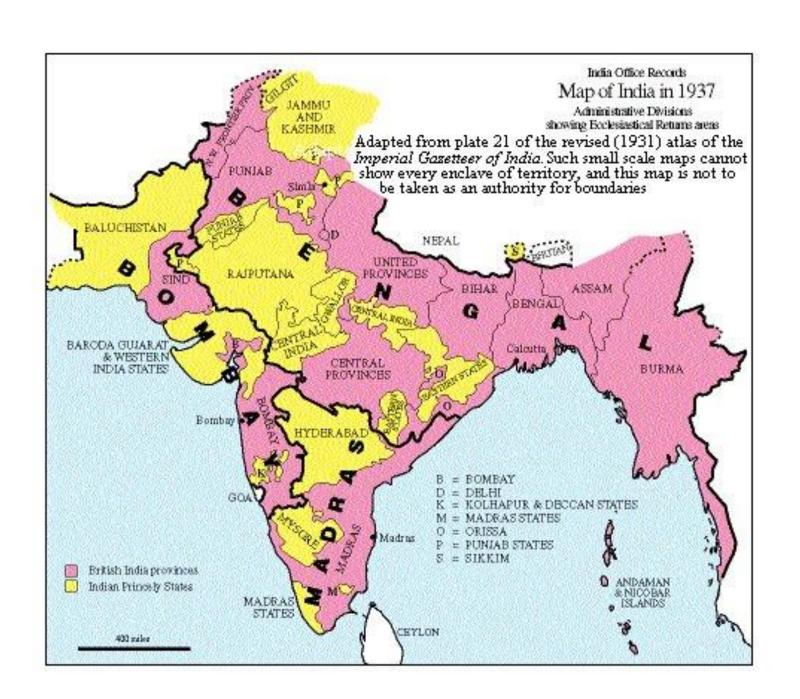
 The country that lies north of the ocean, and south of the snowy mountains, is called Bhárata, for there dwelt the descendants of Bharata. It is nine thousand (yojanas) leagues in extent, and is the (karma bhomi) land of works, in consequence of which men go to heaven, or obtain emancipation.



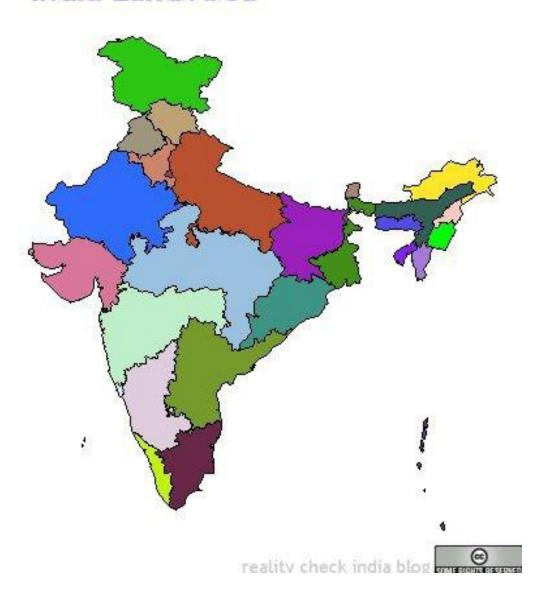


Longmans, Green & Co., London, New York & Bombay.





India Land Area



India Population Cartogram

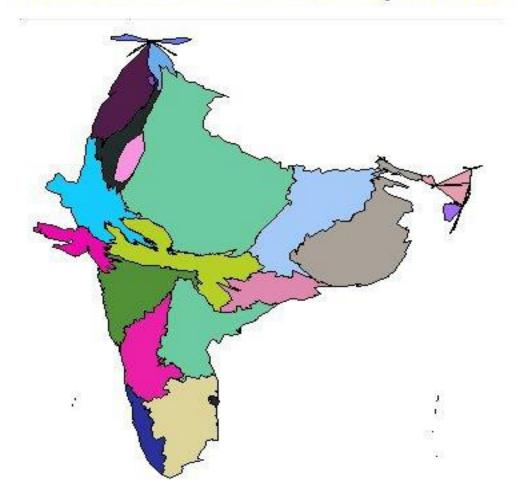


Scheduled Tribe Population

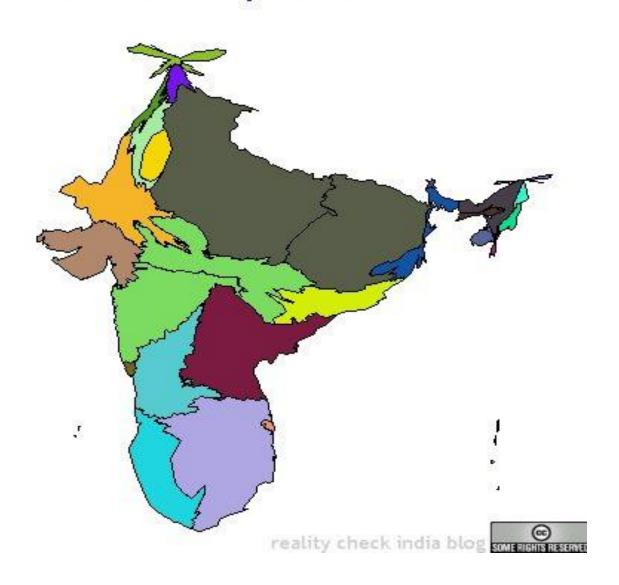


reality check india blog

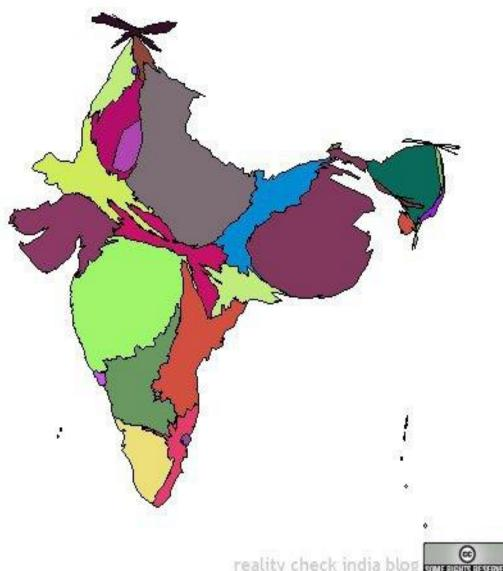
India Scheduled Caste Population



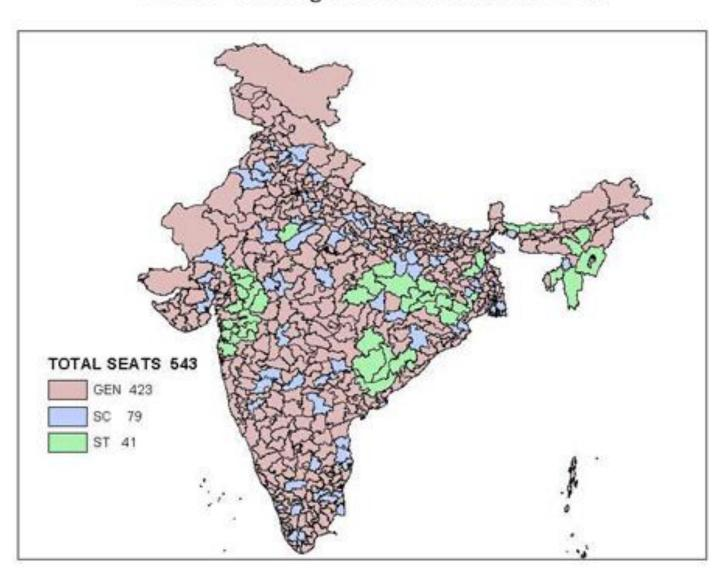
India OBC Population

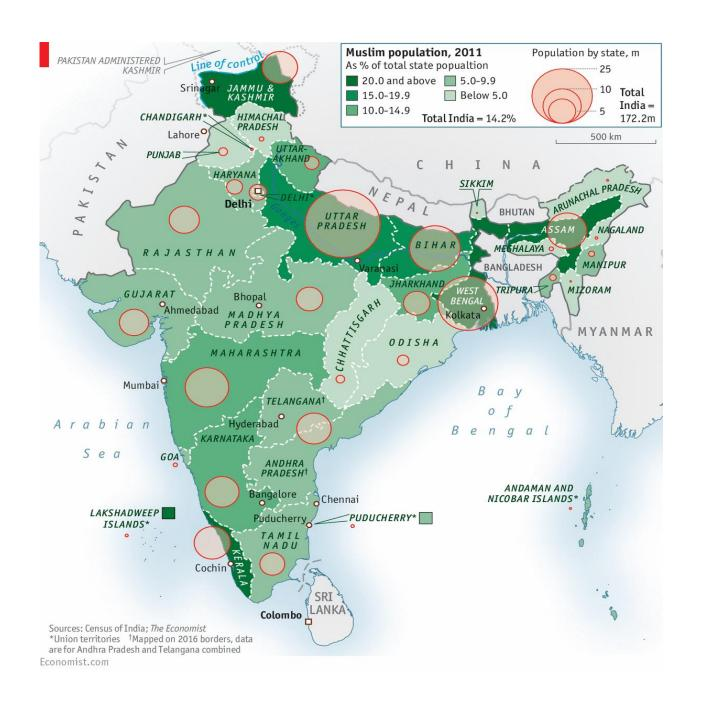


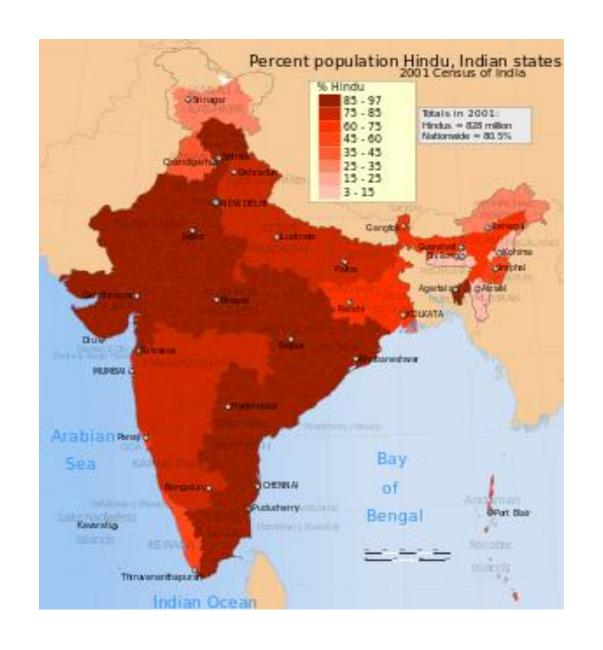
India Forward Class Population

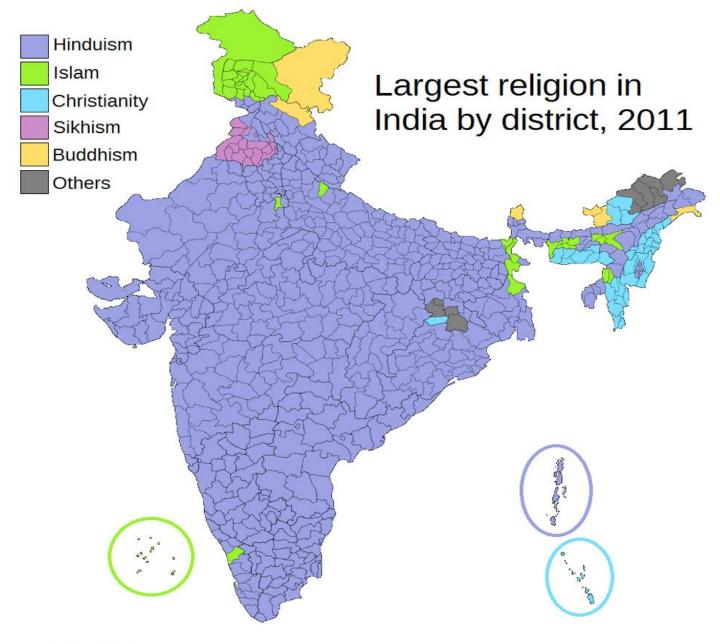


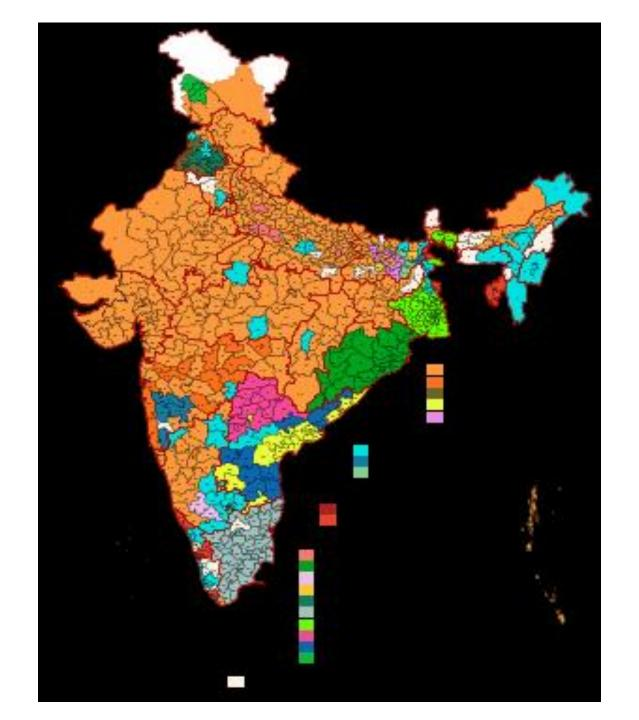
INDIA - Existing Parliament Constituencies

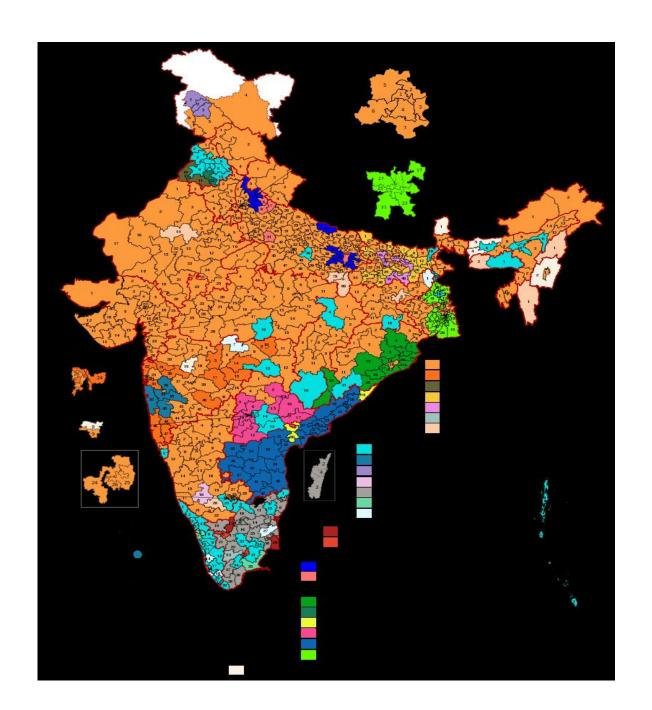


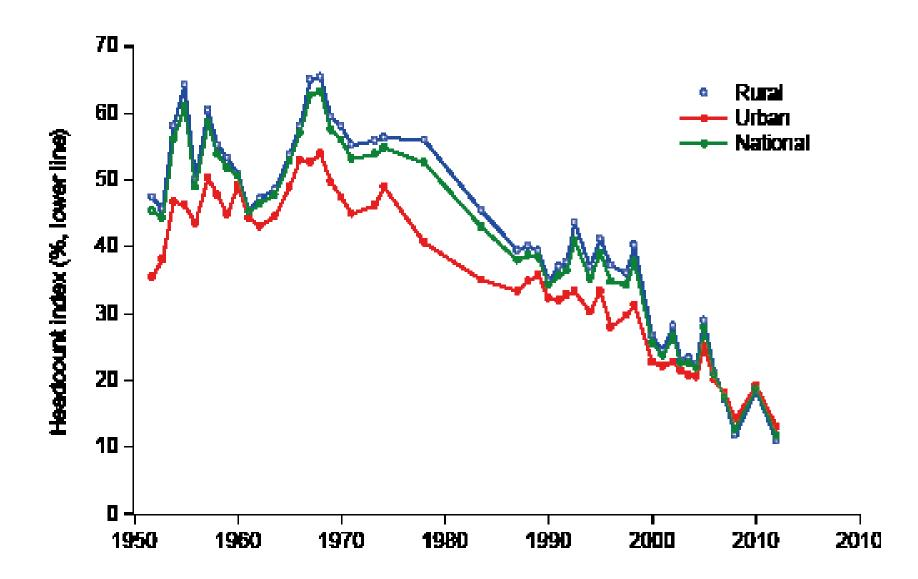













Indian Income Pyramid

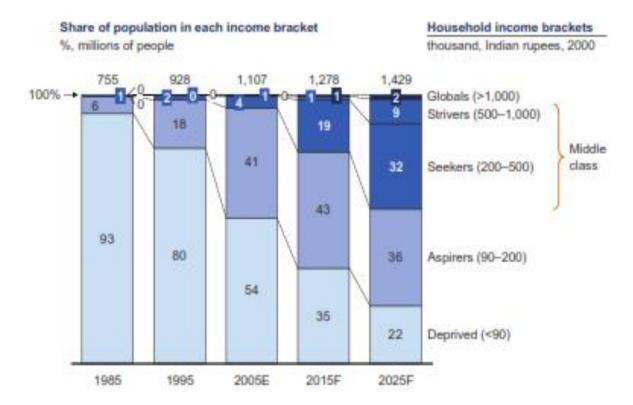
Entire country stratified by NCAER-CMCR 2010 annual income data



HH: HOUSEHOLDS: POP: POPULATION: FIGURES: IN MILLION EXCEPT ANNUAL INCOME STRATA (IN RS LAKH): TOTAL HOUSEHOLDS: 240 MILLION: SOURCE: NCAER-CMCR DOOR-TO-DOOR SURVEY

Exhibit 2

INDIA WILL SEE FURTHER REDUCTION IN POVERTY AND GROWTH OF ITS MIDDLE CLASS



Note: Figures are rounded to the nearest integer and may not add up to 100%.

Source: Mckinsey Global Institute

Exhibit 3

THE SHAPE OF INDIA'S INCOME PYRAMID WILL CHANGE DRAMATICALLY AS INCOMES GROW

